



International Journal of Current Research Vol. 9, Issue, 07, pp.54316-54321, July, 2017

RESEARCH ARTICLE

STUDY ON FISH BIODIVERSITY IN SHERUDANGA BEEL UNDER MITHAPUKUR UPAZILLA, RANGPUR, BANGLADESH

*Md. Abdul Halim

Bangladesh Fisheries Research Institute (BFRI), Freshwater Sub-Station, Jessore – 7402, Bangladesh

ARTICLE INFO

Article History:

Received 13rd April, 2017 Received in revised form 08th May, 2017 Accepted 16th June, 2017 Published online 31st July, 2017

Key words:

Fish Biodiversity, Sherudangabeel, Reduction of biodiversity loss.

ABSTRACT

The present study was conducted to observe the fish biodiversity in Sherudangabeel under Mithapukurupazilla, Rangpur, Bangladesh during the period from January to March 2017. A definite structured questionnaire had used to collect the important data from 50randomly selected both temporary and permanent fishermen from the study areas. The present study had found46 species of fish from the Sherudangabeel. Among the recorded 46 species; four species were highly endangered (8.70%), twenty eight species common (60.87%), seven species locally extinct (15.22%) and seven species were rare (15.22%) respectively. Miscellaneous (23.91%) were the most dominant group followed by Catfishes (15.22%), Carps (15.22%), Barbs and Minnows (17.39%), Perches (8.70%), Snakeheads (8.70%), Eels (6.52%) and Clupeids (4.34%) respectively. In the study area species are classified into four types such as endanger (12.77%), vulnerable (6.38%), near threat (6.38%) and least concern (74.47%). This study will be very helpful to indicate areas of high fish biodiversity and to make fish sanctuary to reduce the loss of fish biodiversity in the Sherudangabeel.

Copyright©2017, Md. Abdul Halim. This is an open access article distributed under the Creative Commons Attribution License, which permits unrestricted use, distribution, and reproduction in any medium, provided the original work is properly cited.

Citation: Md. Abdul Halim, 2017. "Study on fish biodiversity in Sherudanga beel under Mithapukur Upazilla, Rangpur, Bangladesh", *International Journal of Current Research*, 9, (07), 54316-54321.

INTRODUCTION

Bangladesh is an agricultural country (Banglapedia, 2015) Agricultural is included as agriculture, fisheries, livestock (Halim et al., 2017). Fisheries and aquaculture play a crucial role as a source of animal protein for billions of people worldwide and support the livelihoods of 10-12 % inhabitants in the world (FAO 2012). In 2011, global aquaculture production was increased to 62.7 from 59 million tons in 2010 of which 89% came from Asia where Bangladesh achieved 5th position (FAO 2012), which was replaced by 4th position through advancement in 2013 (FAO 2014). Demand for fish is leaping with the population increase in Bangladesh for the last three decades ((FAO 2012) which has increased the land use competition between agricultural crop production and fish farming (Ahmed and Garnett 2011). Bangladesh is blessed with a vast extensive water resources in the form of ponds, natural depressions (haorsand beels), lakes, canals, rivers and estuaries covering an area of 4.56 million ha and 2,640 sq nautical miles area in Bay of Bengal (DoF 2011). The country is represented by the great combined delta and flood plains crisscrossed by numerous rivers and their tributaries. In Bangladesh, total fish production has increased about 1.5 folds in 10 years, from just over 24,40,011 metric tons in 2006-07 to 36,84,245 metric tons in 2014-2015 (DoF 2015).

*Corresponding author: Md. Abdul Halim,

Bangladesh Fisheries Research Institute (BFRI), Freshwater Sub-Station, Jessore – 7402, Bangladesh.

About 6 million peoples are directly or indirectly engage in this sector (DoF 2015). The 'Beel' is a term, used for large surface water body that accumulates surface runoff water through internal drainage channel (Banglapedia 2004). A large portion of rural family members are engaged in fishing from the beels and other open water bodies. Beels are large surface water bodies that accumulate surface runoff water through internal drainage channels; these depressions are mostly topographic lows produced by erosions and are seen all over the country. Bangladesh has a total of about 4,500 beels covering an area of about 1,14,161 ha which is 2.91% of total inland water bodies (DoF 2015). These provide nearly 2.51% of total inland fish production. The overall production of beels is about 88,911 mt which is rather low. The study area of the beelis about 83 acres, while it becomes about 510 acres during rainy season. About 46 different species fish have been found in this beel similar to(Halimel al., 2017;Raushon el al., 2017 andMajumderel al.,2017)Bangladesh ranked third in Asia, with approximately 260 indigenous fresh water species with 143 small indigenous species (Rahman 2005). The inland aquatic habitats of Bangladesh are rich in faunal biodiversity containing at least 265 species of finfish, 63 species of prawn, several species of turtles, tortoises, freshwater mussels and other living aquatic organisms (Rahman et al., 1998). Fish biodiversity has been degraded due to many reasons such as overfishing, aquaculture practice, exotic species, habitat loss and degradation, segmentation, pollution, alterations to hydrology, dredging etc. thus the availability of our indigenous

freshwater fish species have declined to a great extent over the years and many of them are either rare or at the verge of extinction (Halim *et al.*, 2017). Among the 260 freshwater fish species 54 are threatened in Bangladesh (IUCN Bangladesh 2000). Sherudanga *beel* has a great contribution to remove rural poverty and to supply food to the poor fishing community. Considering the above these facts, the present study was carried out to assess fish biodiversity in this *beel*.

MATERIALS AND METHODS

The study was carried out in Sherudanga beel situated in the northern part of Bangladeshunder Mithapukur Upazilla in Rangpur district (Figure 1). The study was conducted during January to March 2017. The area of the beelis about 83 acres, while it becomes about 510 acres during rainy season. The beelis located in Mithapukur Upazila of Rangpur district, Bangladesh. Its geographical coordinates are 25° 34' 30" North, 89° 16' 00" East. There are several beels are scattered in Upazila includingKafrikhalbeel, Chandagaribeel, Chatrabeel. Salinirbeel, Chaitalibeel, BoroPhaliarbeel. Bororuherbeel, 26-bigha Dubla Choribeel, TulshiDangabeel and Sherudangabeel. Among them, Sherudangabeel is largest which is situated to the western side from the Upazila office having 8 km distance. The beel area usually flooded every year. It remained under water most time of the year. From the month of June to September, the depth of water of the beel becomes 3.5 to 4.5 m. At the dry season (January to April), some portion of the beel was dried.

were summarized and processed for analysis by using MS Excel and SPSS-20 version. Tables and graph had been used for data presentation.

RESULTS

A variety of fishes which comprising of 46 species were recorded at Sherudangabeel described bycatfishes, carps, snakehead, perch, eels, barbs and minnows, clupeids and other miscellaneous species which are described below.

Catfishes

Sevenspecies of catfish (15.22%) were recorded in study areas during the period of investigation (Table 1).

Carps

During the period of present investigation seven species of carps (15.22%) were recorded (Table 2).

Snakehead

Four species of snakehead (8.70%) were recorded during study period (Table 3).In case of perch four species of perches (8.70%) were recorded (Table 4).

Eels

Three species of eels (6.52%) were found (Table 5).

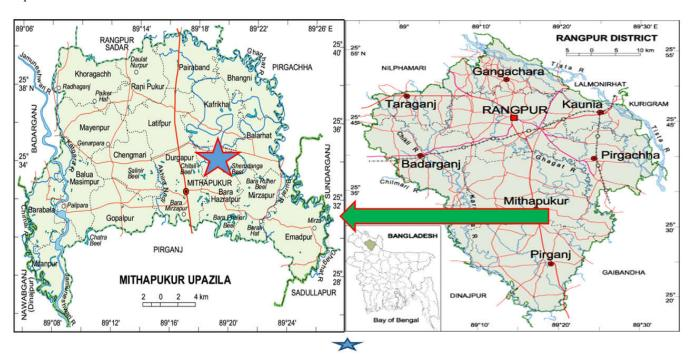


Fig. 1. Study area (Sherudangabeel)

In the study, a total of 50 fishermen (both permanent and temporary) were randomly selected from surrounding the *beel*. At first, primary information was collected from Senior Upazila Fisheries Officer, Mithapukur regarding the fish biodiversity and fish availability in Sherudanga*beel*. During collection of data, both primary and secondary sources were considered. For the study a combination of interview schedule, participatory rural appraisal (PRA) tool such as, focus group discussion (FGD), social mapping and cross interviews with key informants were used for fishermen. The collected data

Barbs and minnows

During study period barbs and minnows (17.39%) were found (Table 6).

Clupeids

In case of clupeids, two species (4.34%) fish were found in the study areas (Table 7).

Table 1. A list of catfishes as recoded during the period of present study

S.No.	Family	Common name	Scientific name	As Survey report	As IUCN (2015a, b)
1	Bagridae	Catfish	Mystuscavasius (Hamilton, 1822)	Highly endangered	Least Concern
2	Bagridae	Striped dwarf catfish	Mystusvittatus (Bloch, 1794)	Common	Least Concern
3	Bagridae	Catfish	Mystusaor (Hamilton, 1822)	Locally extinct	Least Concern
4	Clariidae	Catfish	Clariusbatrachus(Linnaeus, 1758)	Common	Least Concern
5	Heteropneustidae	Stinging catfish	Heteropneustesfossilis (Bloch, 1794)	Common	Least Concern
6	Siluridae	Catfish	Ompokpabda (Hamilton, 1822)	Highly endangered	Endanger
7	Siluridae	Catfish	Ompakbimaculatus (Bloch, 1794)	Highly endangered	Endanger

Table 2. A list of carp species as recorded during the period of study

SI No.	Family	Common name	Scientific name	As Survey report	As IUCN (2015a, b)
1	Cyprinidae	Indian major carp	Labeorohita (Hamiltom, 1822)	Common	Least Concern
2	Cyprinidae	Common carp	Cyprinuscarpio var. communis (Linneaus, 1758)	Common	Least Concern
3	Cyprinidae	Chines carp	Hypophthalmicthys molitrix (Valenciennes in	Common	Least Concern
			Cuvier and Valenciennes, 1844)		
4	Cyprinidae	Chines carp	Ctenopharyngodonidella	Common	Least Concern
			(Valenciennes in Cuvier and Valenciennes, 1844)		
5	Cyprinidae	Indian major carp	Catlacatla (Hamiltom, 1822)	Common	Least Concern
6	Cyprinidae	Indian major carp	Cirrhinuscirrhosus (Bloch, 1795)	Common	Near Threat
7	Cyprinidae	Exotic carp	Aristichthysnobilis (J. Richardson, 1845)	Common	Least Concern

Table 3.A list of snakeheads as recorded during the period of Perchesstudy

SI No.	Family	Common name	Scientific name	As Survey report	As IUCN (2015a, b)
1	Channidae	Snakehead	Channastriatus (Bloch, 173)	Common	Least Concern
2	Channidae	Snakehead	Channa punctatus (Bloch, 173)	Common	Least Concern
3	Channidae	Asiatic snakehead	Channaorientalis (Bloch and Schneider, 1801)	Common	Least Concern
4	Channidae	Giant snakehead	Channamarulius (Hamilton, 1822)	Common	Endanger

Table 4. A list of perch species as recorded during the period of study

SIN	o. Family	Common name	Scientific name	As Survey report	As IUCN (2015a, b)
1	Anabantidae	Striped gourami	Colisafasciatus (Bloch and Schneider 1801	Common	Least Concern
2	Anabantidae	Gourami	Colisalalius (Hamilton, 1822)	Highly endangered	Least Concern
3	Anabantidae	Climbing perch	Anabas testudineus (Bloch, 1792)	Common	Least Concern
4	Centropomidae	Elongated glass perchlet	Chanda nama (Hamilton, 1822)	Common	Least Concern

Table 5. A list of eel species as recoded during the period of present study

SI No.	Family	Common name	Scientific name	As Survey report	As IUCN (2015a, b)
1	Mastacembelidae	Striped spiny eel	Macrognathuspancalus (Hamilton, 1822)	Common	Least Concern
2	Mastacembelidae	One-Striped spiny eel	Macrognathusaculeatus (Bloch, 1786)	Rare	Near Threat
3	Mastacembelidae	Tire-track striped spiny eel	Macrognathusarmatus (Lacepede, 1800)	Rare	Endanger

Table 6. A list of barbs and minnows as recoded during the period of study

SI No.	Family	Common name	Scientific name	As Survey report	As IUCN (2015a, b)
1	Cyprinidae	Barb	Amblypharyngodonmola(Hamilton, 1822)	Common	Least Concern
2	Cyprinidae	Cotio	Rohteecotio (Day, 1878)	Locally extinct	Least Concern
3	Cyprinidae	Indian glass barb	Chela laubuca (Hamilton, 1822)	Locally extinct	Vulnerable
4	Cyprinidae	Minnow/barb	Salmostomabacaila (Hamilton, 1822)	Common	Least Concern
5	Cyprinidae	Spot fin swamp barb	Puntius sophore (Hamilton, 1822)	Common	Least Concern
6	Cyprinidae	Fire-fin barb	Puntius ticto (Hamilton, 1822)	Common	Least Concern
7	Cyprinidae	Olive barb	Puntius sarana (Hamilton, 1822)	Locally extinct	Least Concern
8	Cyprinodontidae	Barb	Esomusdanricus (Hamilton, 1822)	Common	Least Concern

Table 7. A list of clupeid fish species as recorded during the period of study

SI No.	Family	Common name	Scientific name	As Survey report	As IUCN (2015a, b)
1	Clupeidae	Ganga river sprat	Coricasoborna (Hamilton, 1822)	Rare	Least Concern
2	Clupeidae	Shad/Herring	Gaduasiachapra (Hamilton, 1822)	Locally extinct	Vulnerable

Table & A list of miscellaneous	fich enaciae	as recorded during the period of study	
Table 6. A list of miscenaneous	insii species	as recorded during the period of study	

SI No.	Family	Common name	Scientific name	As Survey report	As IUCN (2015a, b)
1	Belonidae	Needle fish	Xenentodoncancila (Hamilton, 1822)	Common	Least Concern
2	Belonidae	Wrestling half breaks	Dermogenvspusilla (Kuhl & van Hasselt, 1823)	Locally extinct	Endanger
3	Chacidae	Indian chaca	Chacachaca (Hamilton, 1822)	Locally extinct	Endanger
4	Nandidae	Meni/Bheda	Nandusnandus (Hamilton, 1822)	Rare	Endanger
5	Cobitidae	Loach	Lepidocephalusguntea (Hamilton, 1822)	Rare	Vulnerable
6	Gobiidae	Goby	Glossogobiousgiuris (Hamilton 1822)	Common	Least Concern
7	Notopteridae	Humped feather back	Notopteruschitala (Hamilton 1822)	Common	Endanger
8	Notopteridae	Humped feather back	Notopterusnotopterus (Pallas, 1769)	Rare	Endanger
9	Cichlidae	Cichlid fish	Oreochromisnilotica (Linnaeus, 1758)	Common	Least Concern
10	Cichlidae	Cichlid fish	Oreochromismossambicus (W. K. H. Peters, 1852)	Common	Least Concern
11	Synbranchiade	Mud eel	Monopleruscnuchia (Hamilton, 1822)	Rare	Near threat

Different types of fish groups found in study area

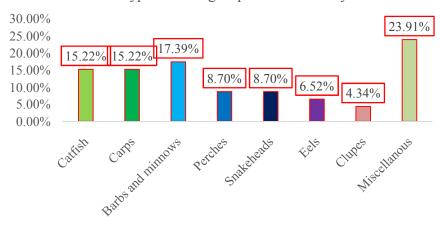


Fig. 2. Different types of fish groups recorded during the period of study

60.87% 15.22% 15.22%

Locally extinct

Rare

Available groups found in the study area

70.00%

60.00% 50.00% 40.00% 30.00%

20.00%

10.00%

Highly

endangered

Fig. 3. Available groups found in study area

Common

Species are classified by IUCN Resd list in the study area

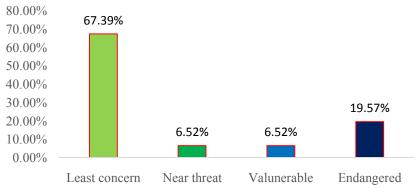


Fig. 4. Species are classified by IUCN Red list

Miscellaneous

Eleven other miscellaneous (23.91%) fish species (Table 8) were recorded during study period. According to their availability, all the species were classified into four types such as Highly endangered, Common, Locally extinct and Rare (Fig: 3). According to IUCN (2015 a, b) Species are classified a. Extinct (EX), b. Extinct in the wild, c. Threatened (1. Critically endanger, 2. Endanger and 3. Vulnerable), d. Near threatened, e. Least concern, f. Data deficient and g. Not evaluate. In the study area species are classified into four types such as endanger (19.57%), vulnerable (6.52%), near threat (6.52%) and Least concern (67.39%) (Fig: 4).

DISCUSSION

Bangladesh having vast and diversified water resources of 4.34 million ha is unique in term of valuable wetland ecosystem and associated aquatic biodiversity ranking third in Asia with approximately 260 indigenous fresh water species (Rahman 2005). During the period of study 46 species of the fish fauna were recorded. Among them, 7 catfishes, 7 species of carps, 4 species of snakeheads, 4 species of perches, 3 species of eels, 8 species of barbs and minnows, 2 species of clupeid species, and other miscellaneous 11 species were found in varying level of abundance similar to (Halim et al., 2017). According to the abundance of fish species, they were categorized into 4 groups like, highly endangered (8.70%), common (60.87%), locally extinct (15.22%) and rare (15.22%) similar to (Halim et al., 2017). Among 46 species the highest numbers of fishes were miscellaneous (23.91%) and the lowest (4.35%) were clupeid. A total of 68 species recorded of fish in water bodies of Itna, Kishoregonj (Sakawat, 2002). A total of 54 species recorded of fish in water bodies of Kafrikhalbeel (Halim et al., 2017). similarly 52 species were found inshorupdahbeel, Manirumpur, Jessore (Majumder et al., 2017) and 55 species were found in the old Brahmaputra river, Mymensingh (Raushon et al., 2017). A total number of 70 species of fishes were identified so far from the Ghariabeel (Chakraborty and Mirza 2007). A total number of 40 species of fish including three exotic species from Chanda beel (Ehshan et al., 2000). About 260 species of freshwater fish recorded belonging to 55 families in Bangladesh (Rahman et al., 1998). A total number 101 species of fish from the Baral beel under Chalanbeel flood plain system in Rajshahiregion (Rana 2003). Asurvey in the Nailbeel an didentified total of 79 fishspecies including 38rarespecies (Nishat et al., 2005). This was because only the observed fishes were recorded. The regular presence of freshwater catfish recorded belonging to the family Siluridae in the beels, haor, baors, flooded water bodies, ponds, streams and rivers of Bangladesh (Siddique, 2001). A total of 92 species of fish and prawn identified from Sylhet-Mymen singh sub-basins (Haroon 2002). A total of 14 species of nonresident fish and resident species identified which 30 were common, 9 rare and 5 highly endangered in Pirlabeel under Netrokona district (Siddique, 2001). A list of 106 fish species published belonging to 68 genera from the district of Mymensingh and Tangail (Doha, 1973). About 105 fish species recorded from Chalanbeel (Ahsan, 2008). There were some rare species which were very incidentally or occasionally available, such as- Botiadario, Clupisomagarua, Puntius ticto, Osteobramaacotioetc. Once upon a time, small fishes were abundant in the rivers, beels, jheels, canals, streams, ponds etc. in Bangladesh (Ahsan, 2008), (Jhingran and Talwar, 1991) and (Shafi and Quddus, 1982). In the study area 46species are

classified into four types such as endanger (19.57%), vulnerable (6.52%), near threat (6.52%) and Least concern (67.39%). A total of 105 fish species where 45 where threatened including 25 endangered, 14 vulnerable and 6 critically endangered fish species in the Chalanbeel (Ahsan, 2008). A total 106 species of fishes belonging to 10 orders, 31 families and 71 genera including critically endangered (6), endangered (20), vulnerable (10) and threatened (18) from Chalanbeel (Sayeed, 2010). But now-a-days, these species of fish are going to be disappeared despite of their ability to reproduce naturally due to environmental degradation. Fish habitat destruction by roads, embankments, drainage and flood control, and natural siltation along with over-fishing, have been commonly cited as causes of the deterioration of the country's resources(Ali 1997) and (Hughes 1994).

Conclusion

Sherudangabeel has a rich fish biodiversity. But now a days it has been faced large threat due to huge fishing pressure, overfishing, environmental pollution, siltation, urbanization and human intervention. All these threat have been created a great impact on beel ecology and ecosystem. As a result, the water quality is deteriorating day by day and the availability of fish species and another aquatic biodiversity is decreasing gradually. The complete drying up in many parts of this beel is a common scenario during lean season, which is detrimental to fish populations and ecosystem. The findings of the study will be applicable to the management of this beel. Our govt. should take proper steps to save fish biodiversity in this beel. People in adjacent areas should awareness. Moreover, the findings will to be useful to students, researchers and policy makers.

REFERENCES

Ahmed,N. andGarnett,S.T.2011.Integrated rice-fish farming in Bangladesh. Meeting the challenges of food security. *Food Security*. 3(1): 81-92. http://dx.DOI.org/10.1007/S12 571-011-0113-8.

Ahsan, M.R.U. 2008. A study of fish biodiversity and marketing system in Chalanbeel. MS thesis, Department of fisheries biology & genetics, Bangladesh Agricultural University, Mymensingh.

Ali, M.Y. 1997. Small indigenous fish species culture in Bangladesh, proceedings of national workshop on small indigenous fish culture in Bangladesh, IFADEP-SP, Dhaka. Bangladesh, 1997.

Banglapedia 2004. National encyclopedia of Bangladesh. Asiatic society of Bangladesh, 1st edition February, Dhaka, Bangladesh.

Banglapedia 2015.National Encyclopedia of Bangladesh, Asiatic Society of Bangladesh, 1st Edition February, 2012,Dhaka, Bangladesh. Available from url:www.Banglapedia.org. [Accessed February 07, 2015].

Chakrobarty, B. K. and Mirza, M. J. A. 2007. Study of aquatic biodiversity of Ghariabeel of Bangladesh, West Bengal India, West Bengal science society. *Journal of Crop and Weed*, 3: 23-24.

DoF (Department of Fisheries). MatsyaSankalan, annual report.Ministry of fisheries and livestock. The Government of Peoples Republic of Bangladesh, Dhaka, 129. (In Bengali).

DoF(Department of Fisheries) 2011. Sangkalan(In Bangla). Ministry of fisheries and livestock.National fish week

- 2011. Publishedby director general, department of Fisheries, Dhaka.
- Doha, S.1973. Fishes of the districts of Mymensingh and Tangail. *Bangladesh Journal of Zoology*, 1: 1-10.
- Ehasan, M. A., Hossain, M.S., Razzaque, A. and Alam, M.S. 2000. A usual but important fishing of Chanda *beel. Bangladesh Journal of Zoology*, 28: 69-74.
- FAO 2012. The State of world fisheries and aquaculture. Food and Agriculture Organization of the United Nations, Rome, Italy.
- FAO 2014. The state of world fisheries and aquaculture. Food and Agriculture Organization of the United Nations, Rome, Italy.
- Halim, M.A., Salam, M.A. and Hossain, M.S. 2017. Fish biodiversity in Kafrikhal*beel*under MithapukurUpazila, Rangpur, Bangladesh. *International Journal of Fisheries and Aquatic Studies*, 5(2): 487-491.
- Haroon, A.K.Y., Halder, G.C., Rahman, S.C., Razzaque, M.A., Alam, M. and Amin, N.S.M.2002. Sylhet Mymensinghbasin fish stock assignment. Final report. BFRI Riverine Station. Chandpur-3602, Bangladesh, 81 pp.
- Hughes, R., Adnan, S. and Dalal, C.B. 1994. International institute for environment and development. Research and advisory services, London.
- IUCN Bangladesh 2015a. Red list of Bangladesh: A brief on assessment result 2015. IUCN, International Union for Conservation of nature, Bangladesh. Country office Dhaka Bangladesh, 24 pp.
- IUCN Bangladesh 2015b. Red list of Bangladesh volume 5: Freshwater fishes. IUCN, International Union for Conservation of nature, Bangladesh. Country office Dhaka Bangladesh, pp xvi+360.
- IUCN Bangladesh. Red book of threatened fishes of Bangladesh. Islam, M.A., Ameen, M. and Nishat, A.(Eds.). The world conservation union, Dhaka, Bangladesh, 2000.
- Jhingran, A.G. and Talwar, P.K.1991. Inland fisheries of India and adjacent countries. Oxford and IBH publishing co. Pvt.Ltd. Calcatta. 1: 541 pp.
- Majumder, L., Riar, M. G. S., Raushon, N. A., Soniya, S. and Mondal, R. P. 2017. Biodiversity of shorupdah*beel*,

- Manirumpur, Jessore. *Journal of Bioscience and Agriculture Research*, 13(02): 1116-1121.
- Nishat, I., Khan, M.H. and Molla, A.R. 2005. Restoration and suitable management of fish resources of Nail *beel* in Kapasia: A Participatory ecosystem approach, JatiaMatshaPakkha, 24pp.
- Rahman, A.K.A.2005. Freshwater fishes of Bangladesh. *Zoological Society of Bangladesh*, Dhaka. 86-87 pp.
- Rahman. 1998. Women's participation in aquaculture and fisheries for poverty alleviation in Bangladesh: Proshika's experience", 5th Asian fisheries forum for international conference on fisheries and food security beyond the year 2000, Chiang Mai, 11-14 November Thailand.
- Rana, R. 2003. Utilization of aquatic resources and livelihood strategies of the fishing communities around the Baralbeel in Sirajgong district. MS Thesis, Department of Zoology Rajshahi University, 157pp.
- Raushon, N. A., Riar, M. G., Soniya, S., Mondal, R. P. and Haq, M. S. 2017. Fish biodiversity of the old Brahmaputra river, Mymensingh. *Journal of Bioscience and Agriculture Research*, 13(01): 1109-1115.
- Sakawat, H.B. 2002.Haor fisheries resources in ItnaUpazila under the district of Kishoregonj and their management practices. M.S thesis, Department of Fisheries Management, BAU, Mymensingh, 48 pp.
- Sayeed, M.A. 2010. Fish biodiversity in the challan *beel*, a natural depression in North West Bangladesh, PhD Thesis, Department of Fisheries Biology and Genetics, BAU, Mymensingh.
- Shafi, M. and Quddus, M.M.A. 1982. Bangladesher Mathsya Shampad (Fisheries of Bangladesh). (In Bengali). Bangla Academy, Dhaka, 444 pp.
- Siddique, M.A. 2001. A study on socio-economic status of fishermen and fish marketing system in Mymensingh district, Bangladesh. MS thesis, Department of Fisheries Management, Bangladesh Agricultural University, Mymensingh, 66pp.
